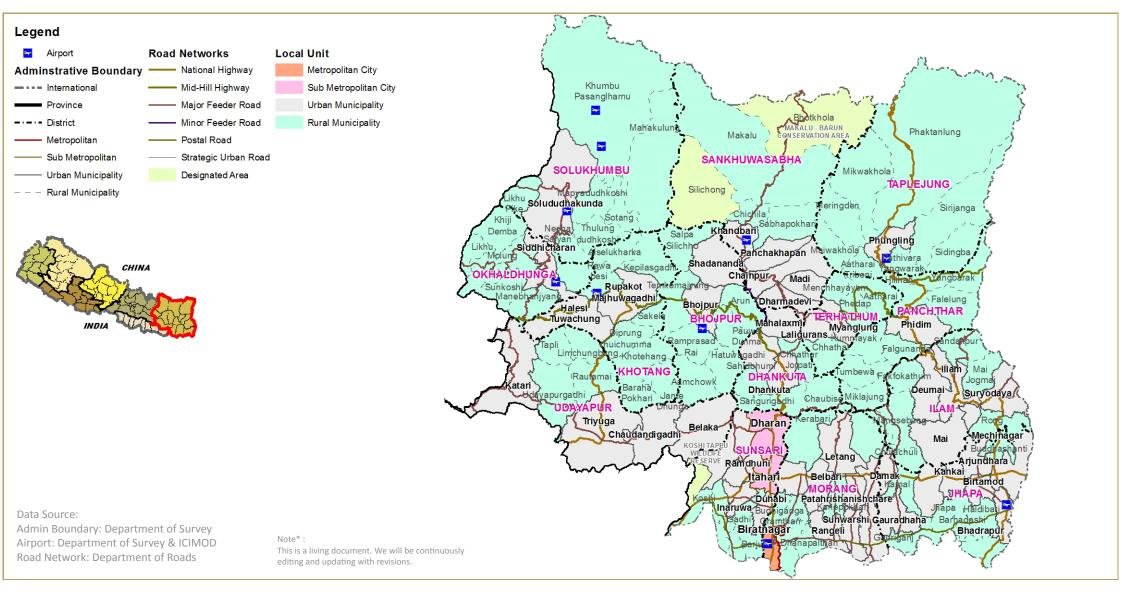
PROVINCE $(\mathbf{1})$ **PROFILE**

Administrative Boundary



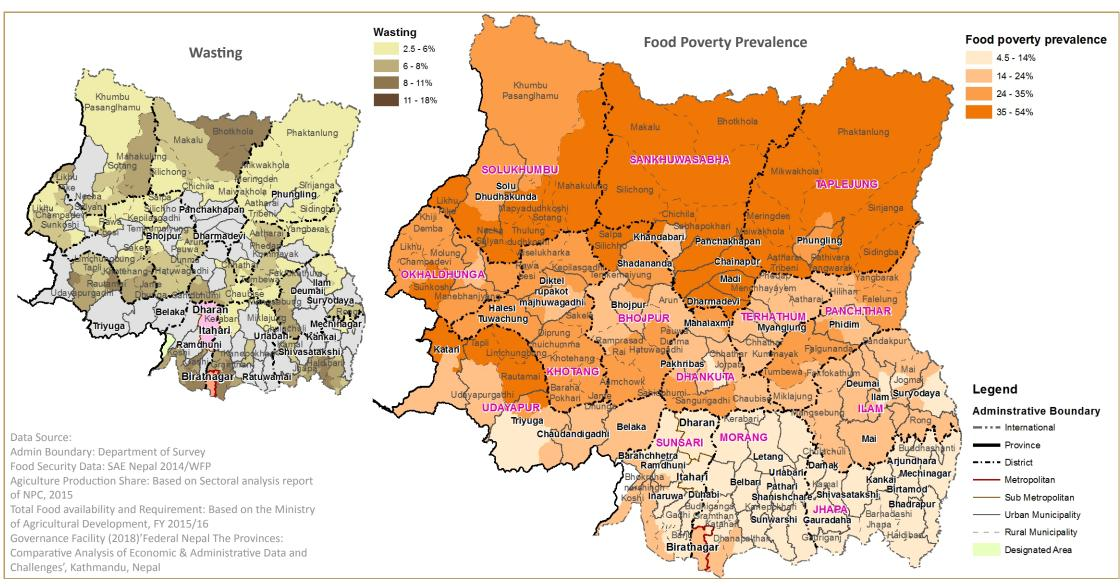
Designated Areas 46 Urban Municipalities **L** Metropolitan City **4** Districts 2 Sub-Metropolitan Cities **88** Rural Municipalities - Makalu-Barun Conservation Area - Koshi Tappu Wildlife Reserve



PROVINCE (1) PROFILE

EMERGENCY RESPONSE PREPAREDNESS

Source Food & Nutrition



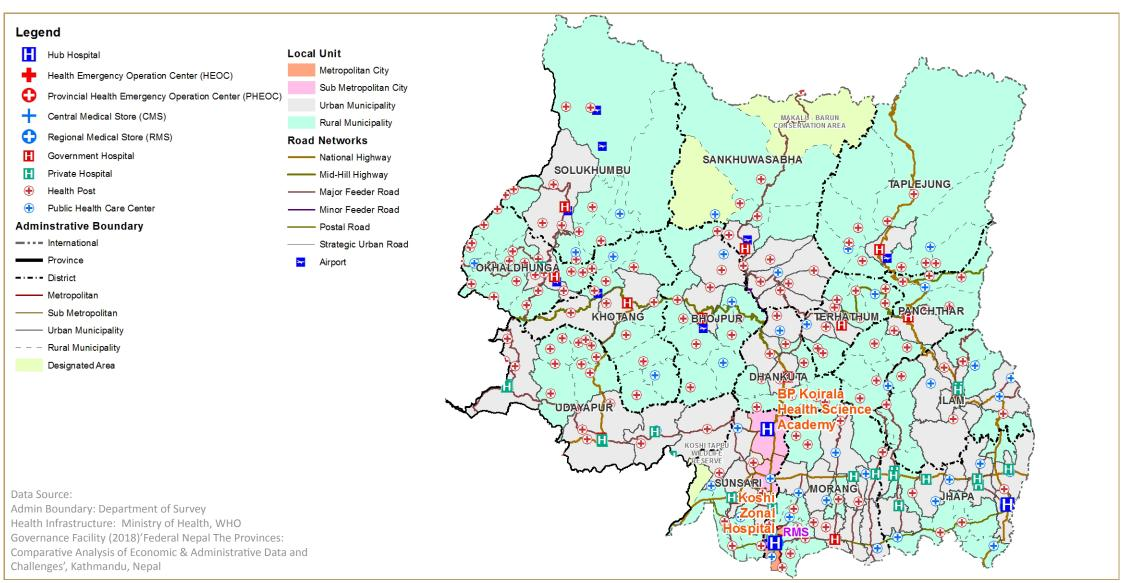
Agriculture 20.52%

1,212,059 Mt Total Available Food 891,850 Mt Food Requirement

as of June 2019



🕈 Health Services



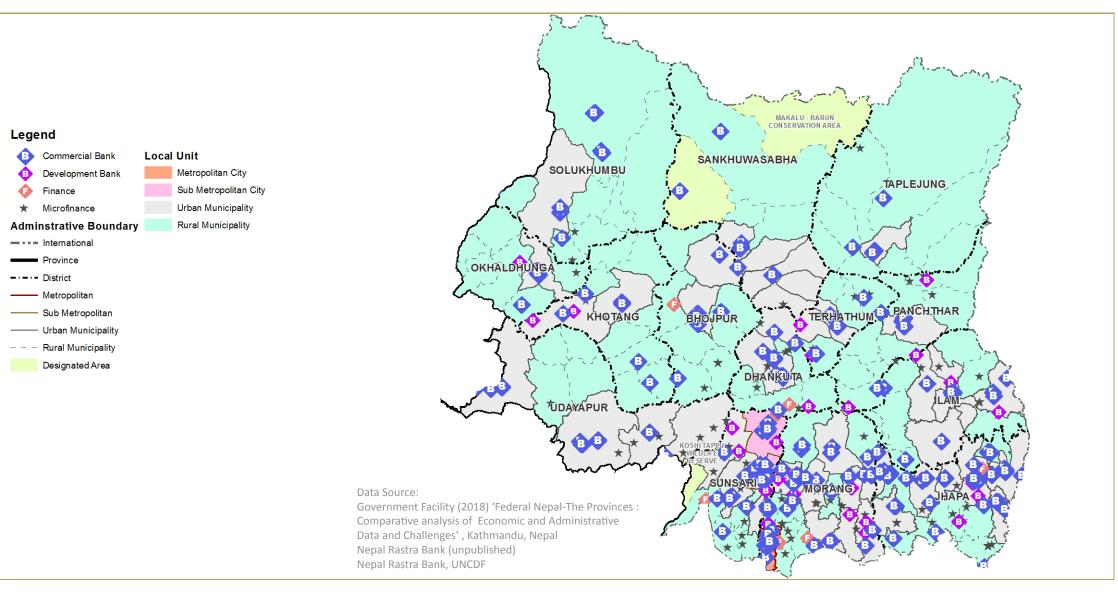
Total Public Health Facilities

ies 132 Non-Public Health Facilities

- 3 Hub Hospitals
 18 Hospitals (Public)
 1 Regional Medical Store
- 41 Primary Health Centres 648 Health Posts 34 Urban Health Centres
- 41 Community Health Units
 - 9 Other Health Facilities



EFinancial Services



Financial Institutions

376 Commercial Banks 86 Development Banks

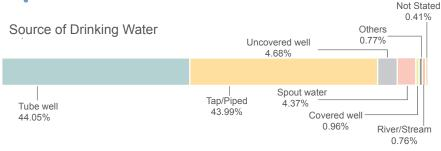
19 Finance Companies 10,001**Population per Branch**

as of June 2019

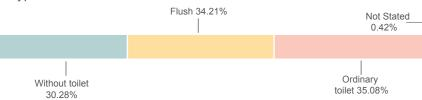
POPULATION Male 👖 Female 👗 >60 2,166,536 Male 20-59 Female 2,368,407 5-19 Average HH Size 4.57 0-4Sex Ratio 91.48 600K 1200K 1200K 600K n 0

Total Households Total Population 992,445 4,534,943

WATER AND SANITATION



Type of Toilet Used



HUMAN DEVELOPMENT INDICATORS



15571.26 NPR million **Gross Domestic Product** 33.62 per thousand Infant Mortality Rate

Human Development Index

Life expectancy



Population

FOOD

Income source of the household

18.11% Non-octicultur

as of June 2019 **VULNERABLE GROUPS** 3 P 10.7% Lactating Estimated based on population age 00-23 months by total population. Differently Elderly Population abled 2.7% 9.07% 51,959 Pregnant Estimated based on expected pregnant Population population by total population. 42,681 Estimated based on total live births 8.29% Neonate 2.3% ٣

by total population.

57.00%

43.00%

Sufficiency of agriculture product

for household consumption

Icons : https://thenounproject.com/

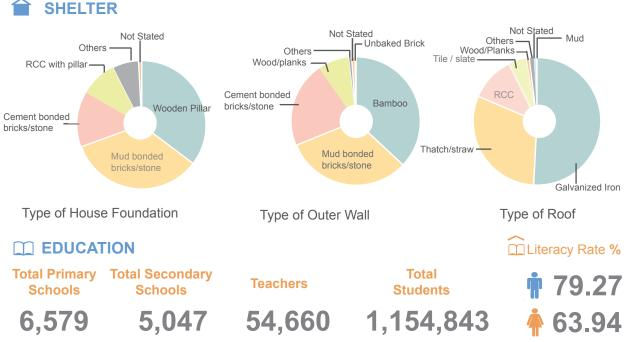
Sources

Population/WASH/Differently able/Elderly/Shelter: Province Summary Population Census 2011

Human Development/Education:

Government Facility (2018) 'Federal Nepal-The Provinces Comparative analysis of Economic and Administrative Data and Challenges (Nepal Human Development Report, 2014 & Population Monograph of Nepal Volume II, 2014; Flash Report 20 16/17, DoE

Vulnerable (Neonate, Pregnant & Lactating) : Calculated from Annual Report, DoHS (2016/17)



EMERGENCY RESPONSE PREPAREDNESS