

PROVINCE **5** PROFILE

Administrative Boundary



12 Districts 4 Sub-Metropolitan City 73 Rural Municipality Rural Municipality

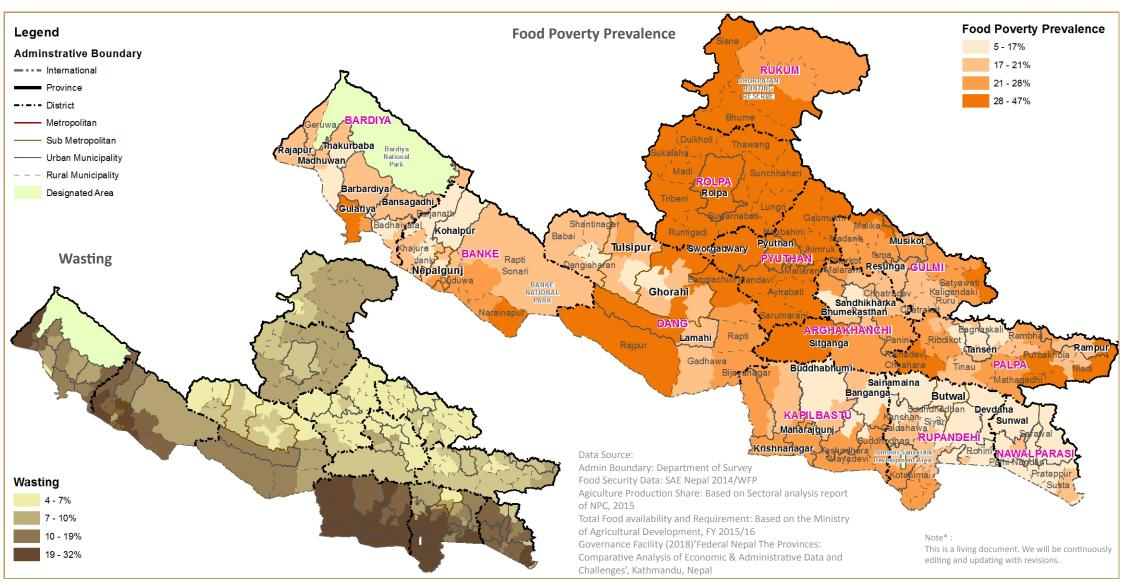
Designated Area

- Dhorpatan Hunting Reserve
- Banke National Park
- Bardiya National Park
- Lumbini Sanskritik Development Area

as of May 2018

PROVINCE 5 PROFILE

Food & Nutrition



Agriculture 17.62%

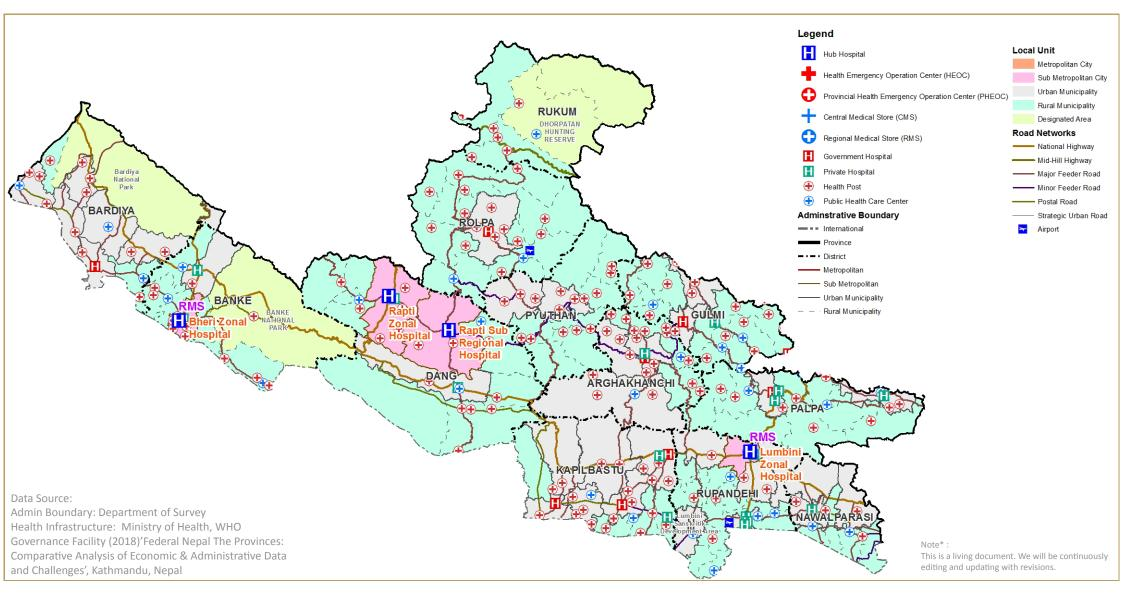
1,070,457 Mt Total Available Food 905,233 Mt Food Requirement

as of May 2018



PROVINCE **5** PROFILE

***** Health Services



Total Public Health Facilities

670



4Hub Hospital3118Hospital (Public)5702Regional Medical Store27

31Primary Health Centre570Health Post

Urban Health Centre

Community Health Unit <u>Other H</u>ealth Facility

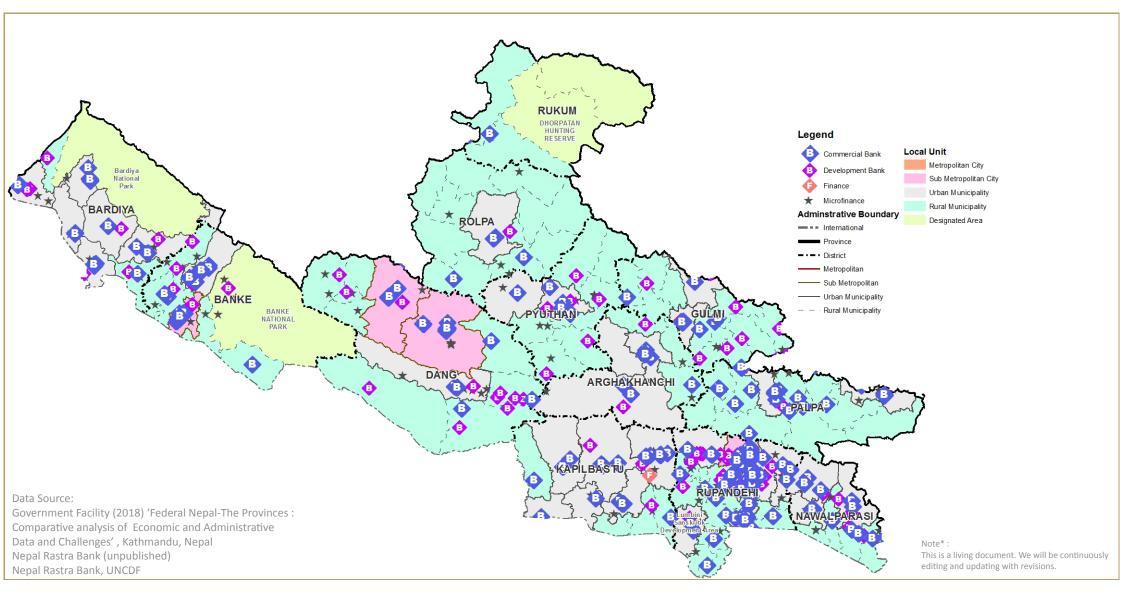
15

g



PROVINCE **5** PROFILE

Financial Services



Total Financial Institutions

624

382 Commercial Banks 218 Development Banks

24 Finance

8659 Population per Branch

as of May 2018

5.08

PROVINCE(5)**PROFILE**

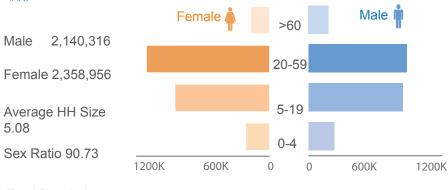
Neonate

Income source of the household

.3.47% 16.52 % Non. 801 Culture

EMERGENCY RESPONSE PREPAREDNESS

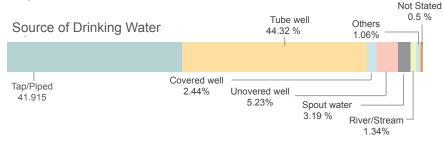


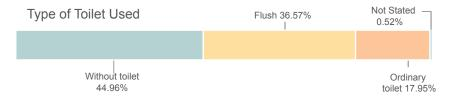


Total Population 4,499,272

Total Households 885,203

WATER AND SANITATION





Gross Domestic Product

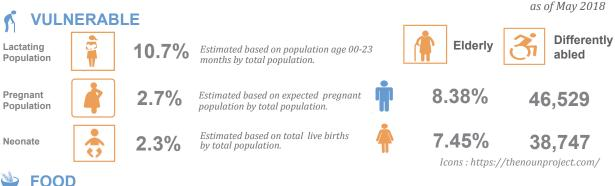
Human Development Index

Infant Mortality Rate

Life expectancy

HUMAN DEVELOPMENT INDICATOR





56.56 %

43.34 %

Sufficiency of agriculture product

for household consumption

Sources

Population/WASH/Differently able/Elderly/Shelter Province Summary Population Census 2011

Human Development/Education:

Government Facility (2018) 'Federal Nepal-The Provinces Comparative analysis of Economic and Administrative Data and Challenges (Nepal Human Development Report, 2014 & Population Monograph of Nepal Volume II, 2014; Flash Report 20 16/17, DoE

Vulnerable (Neonate, Pregnant & Lactating) : Calculated from Annual Report, DoHS (2016/17)

Note* :

This is a living document. We will be continuously editing and updating with revisions.

