Administrative Boundary



11 Districts

 $oldsymbol{1}$ Metropolitan City

26 Urban Municipality

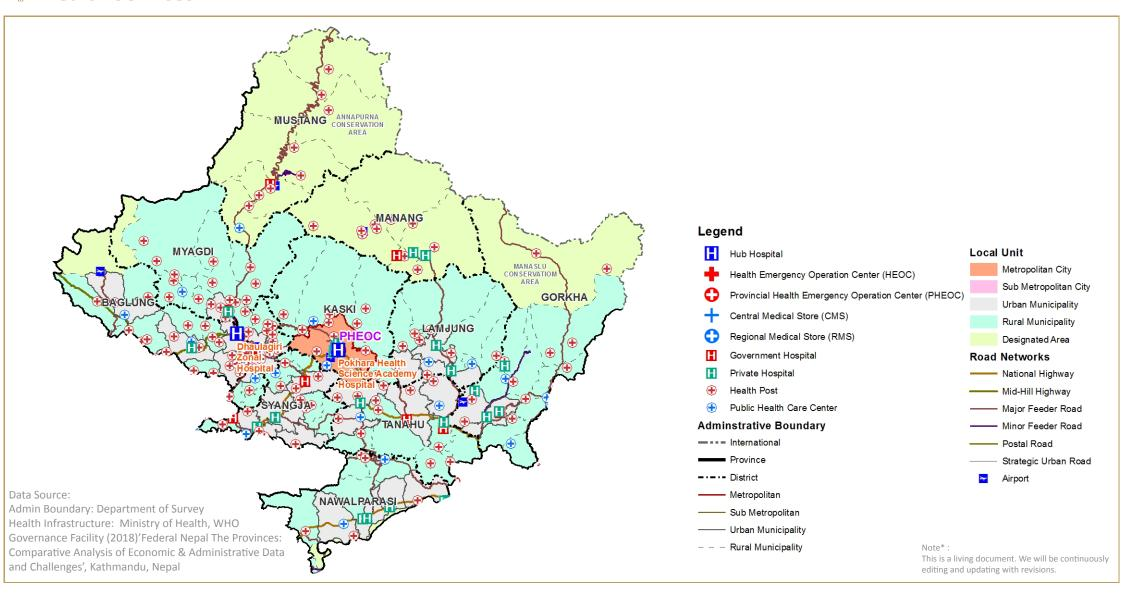
58 Rural Municipality

Designated Area

- Manasalu Conservation Area
- Annapurna Conservation Area
- Dhorpatan Hunting Reserve
- Chitawan National Park



Health Services



Total Public Health Facilities

607

es 93

Non-Public Health Facilities

2 Hub Hospital 24 14 Hospital (Public) 492 1 PHEOC 34

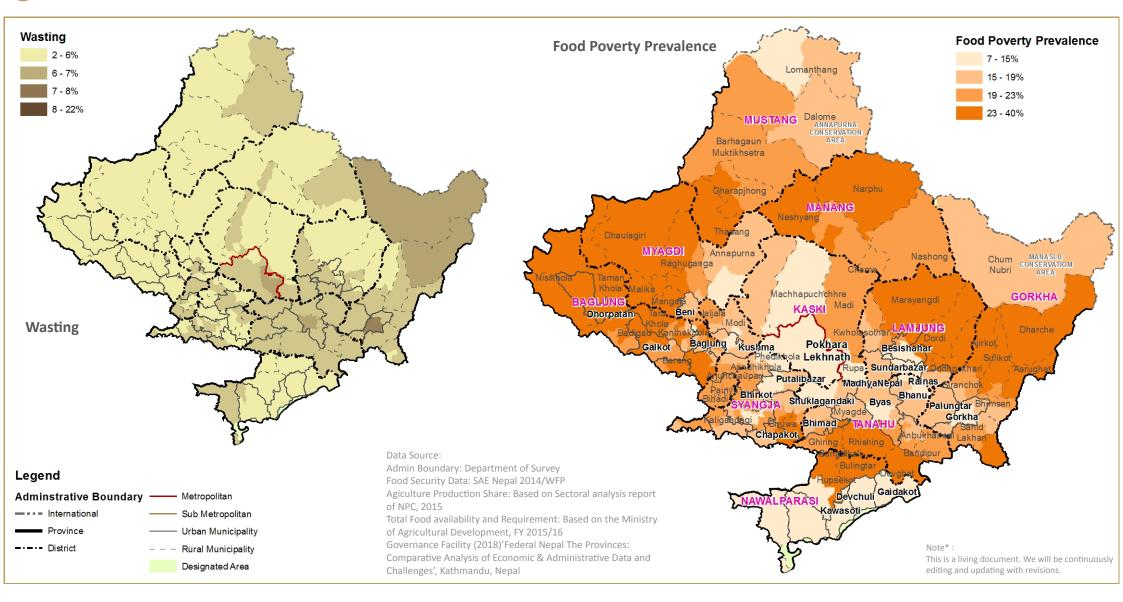
24 Primary Health Centre
492 Health Post
34 Urban Health Centre

32 Community Health Unit 12 Other Health Facility



PROVINCE 4 PROFILE

Food & Nutrition

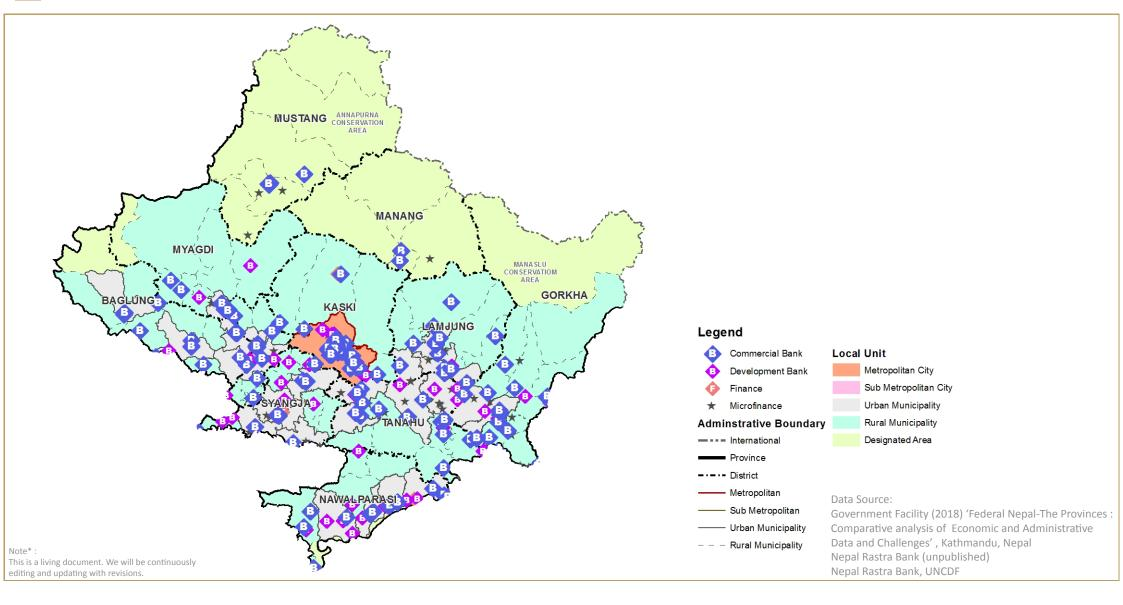


Agriculture Production Share 11.41%

558,152 Mt Total Available Food

467,492 Mt Food Requirement

Financial Services



Total Financial Institutions

427

233 Commercial Banks 177 Development Banks

17 Finance

5,022
Population per Branch

POPULATION

1200K

WATER AND SANITATION

1,090,808

Female 1,312,949

Average HH Size

Sex Ratio 83.08

Total Population

Source of Drinking Water

2,403,757

Tap/Piped

80.02%

4.16

PROVINCE 4 PROFILE

EMERGENCY RESPONSE PREPAREDNESS

as of May 2018





Male 👖

600K

Others

0.52%

1200K

Not Stated

0.38%

River/Stream

0.74%



2.4%

Estimated based on population age 00-23 months by total population.







Differently abled

Pregnant Population

2.8%

Estimated based on expected pregnant population by total population.



11.15%

29,515

Neonate Population



Estimated based on total live births by total population.



Sources

10.17%

Province Summary Population Census 2011

Human Development/Education:

25.501

Icons: https://thenounproject.com/

FOOD

Income source of the household 13.52% Non-agricultur 67.80% 32.20% Sufficiency of agriculture product for household consumption

Data and Challenges (Nepal Human Development Report, 2014 & Population Monograph of Nepal Volume II, 2014;

Flash Report 20 16/17, DoE

Vulnerable (Neonate, Pregnant & Lactating):

Wood/Planks

Population/WASH/Differently able/Elderly/Shelter:

Government Facility (2018) 'Federal Nepal-The Provinces Comparative analysis of Economic and Administrative

Calculated from Annual Report, DoHS (2016/17)

This is a living document. We will be continuously editing and updating with revisions.

Thatch/straw

SHELTER

Not Stated Type of Toilet Used Flush 64.00% 0.39% Without toilet Ordinary 14.51% toilet 21.10%

Female A

600K

578,219

Total Households

Tube well

Uncovered well

5.01%

2.27%

>60

20-59

5-19

Covered well

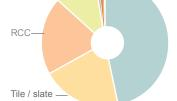
2.96%

Spout water

8.10%

Not Stated Unbaked Brick Bamboo Wood/planks-Others Others Wooden Pillar RCC with Pillar Cement bonded bricks/stone Cement bonded bricks/stone Mud bonded Mud bonded bricks/stone bricks/stone

Type of Outer Wall



Not Stated

Mud

Others

Type of Roof

HUMAN DEVELOPMENT INDICATOR



EDUCATION

Type of House Foundation

Schools

Total Primary Total Secondary Schools

Teachers

Total **Students**



Galvanized Iron

4,543

3,829

45,601

711,443