Administrative Boundary



13 Districts 1 Sub-Metropolitan City 74 Rural Municipality

3 Metropolitan City

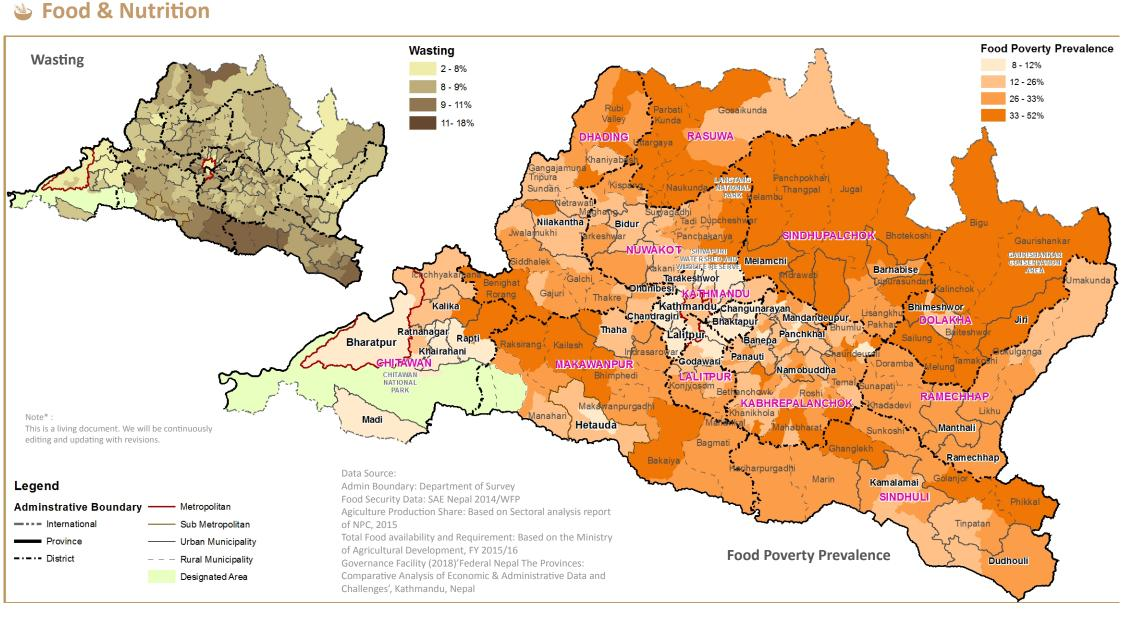
41 Urban Municipality

Designated Area

- Gaurishankar Conservation Area
- Langtang National Park
- Shivapuri Watershed & Wildlige Reserve
- Chitawan National Park





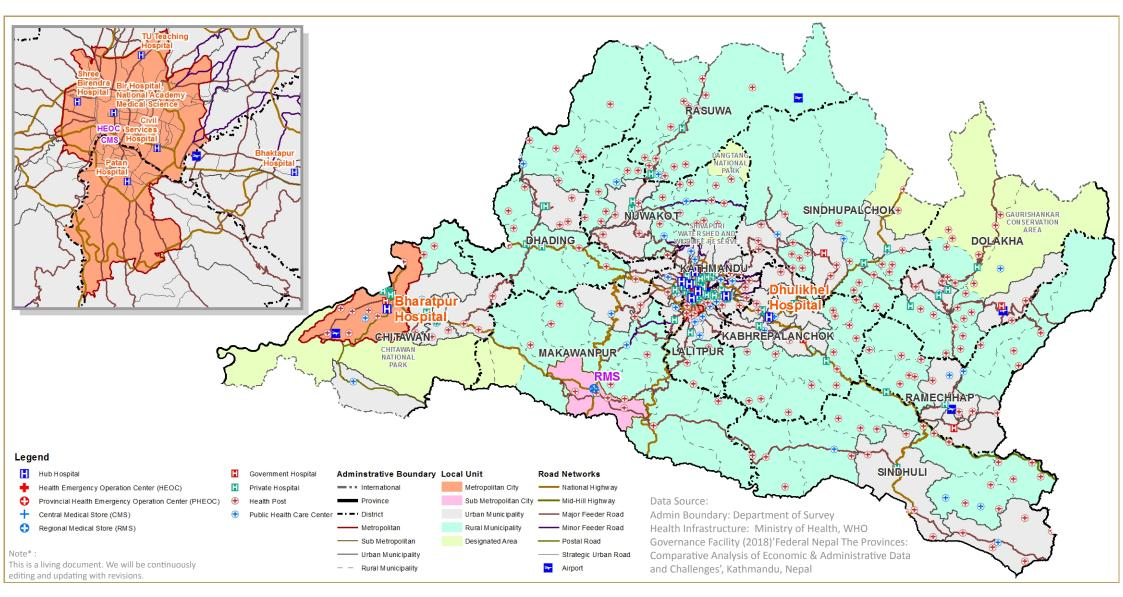


Agriculture 22.99%

690,901 Mt Total Available Food

1,225,930 Mt Food Requirement

Health Services



Total Public Health Facilities

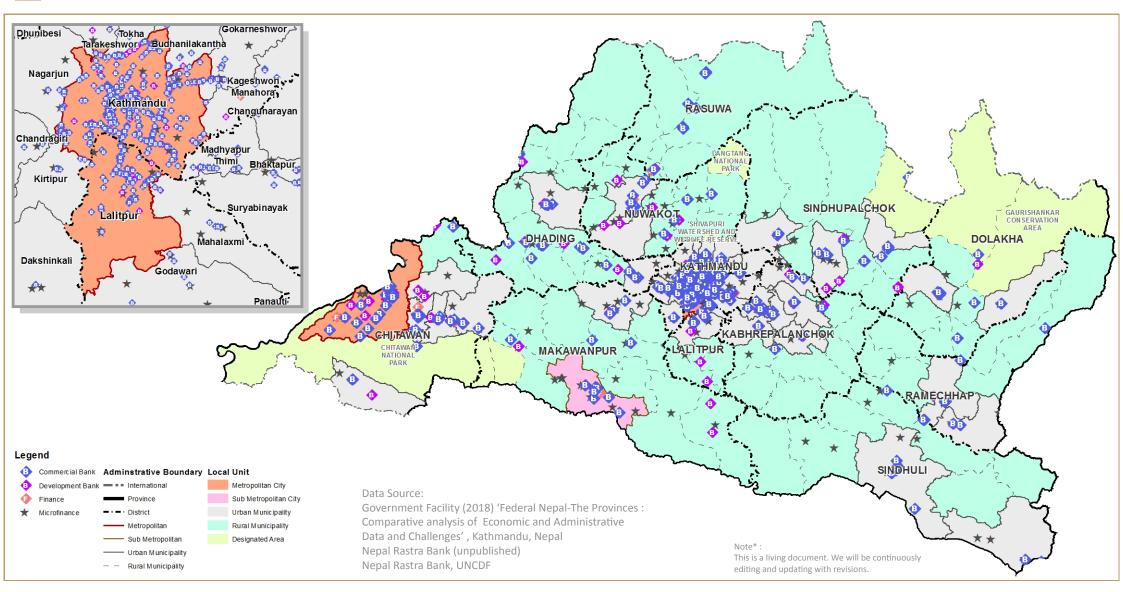
1057 8 Hub Hospital (Public) Non-Public Health Facilities

Primary Health Centre Health Post Central Medical Store 90 **Urban Health Centre**

Regional Medical Store

Community Health Unit Other Health Facility HEOC

Signature Financial Services



Total Financial Institutions 1.158

871 Commercial Banks
221 Development Banks

66 Finance

5,293
Population per Branch

5,529,452

PROVINCE (3) PROFILE

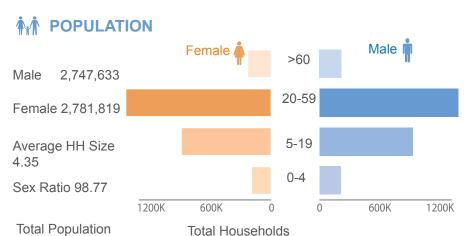
Lactating

Pregnant

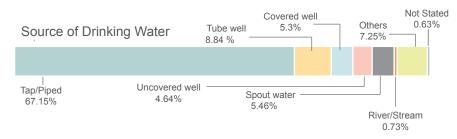
Neonate

Population

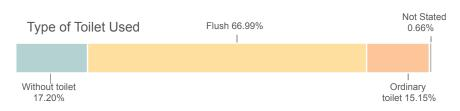
as of May 2018



WATER AND SANITATION



1,270,797



HUMAN DEVELOPMENT INDICATOR



VULNERABLE



10.5%

2.5%

2.2%

Estimated based on population age 00-23 months by total population.

population by total population.

by total population.

Estimated based on total live births



Elderly



Differently abled



8.00% 48.556

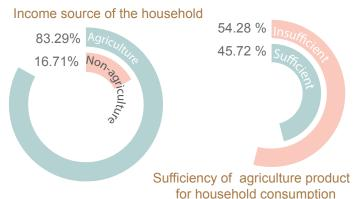


8.48%

41.390

Icons: https://thenounproject.com/





Sources

Population/WASH/Differently able/Elderly/Shelter. Province Summary Population Census 2011

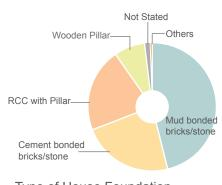
Human Development/Education:

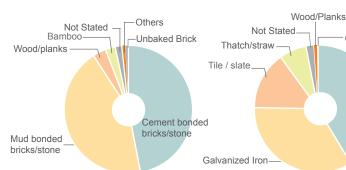
Government Facility (2018) 'Federal Nepal-The Provinces Comparative analysis of Economic and Administrative Data and Challenges (Nepal Human Development Report, 2014 & Population Monograph of Nepal Volume II, 2014; Flash Report 20 16/17, DoE

Vulnerable (Neonate, Pregnant & Lactating):

Calculated from Annual Report, DoHS (2016/17)

This is a living document. We will be continuously editing and updating with revisions.





Type of House Foundation

SHELTER

Type of Outer Wall

Type of Roof

EDUCATION

Schools

Total Primary Total Secondary Schools

Teachers

Total **Students**



Others

7,256

7,502

81,924

1,478,223