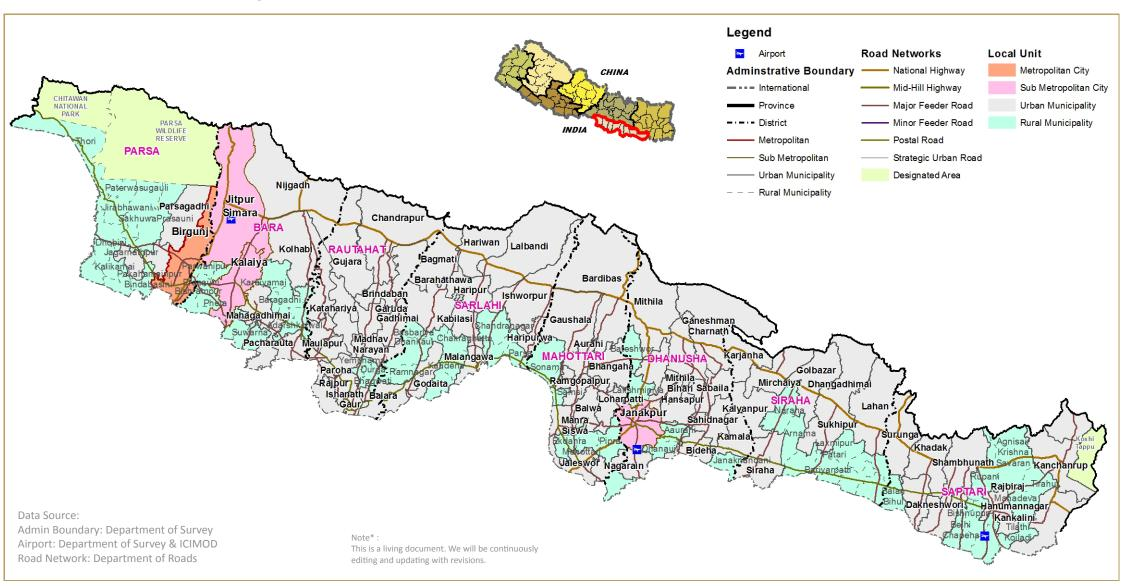
Administrative Boundary



Districts

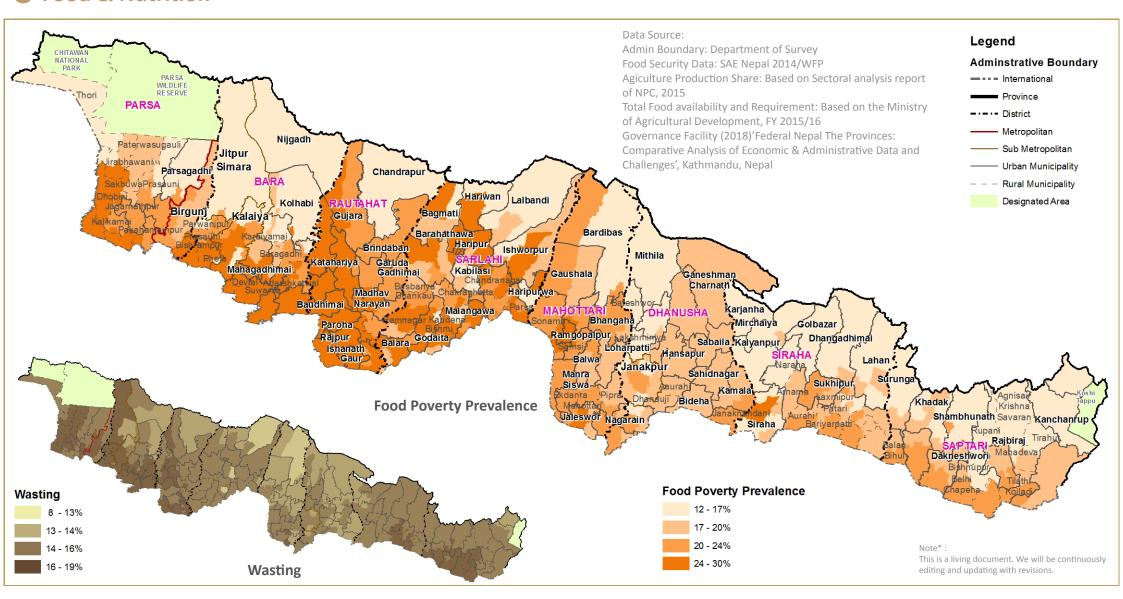
Metropolitan City

73 Urban Municipality 3 Sub-Metropolitan City 59 Rural Municipality

Designated Area

- Chitawan National Park
- Parsa Wildlife Reserve
- Koshi Tappu Wildlife Reserve

Food & Nutrition



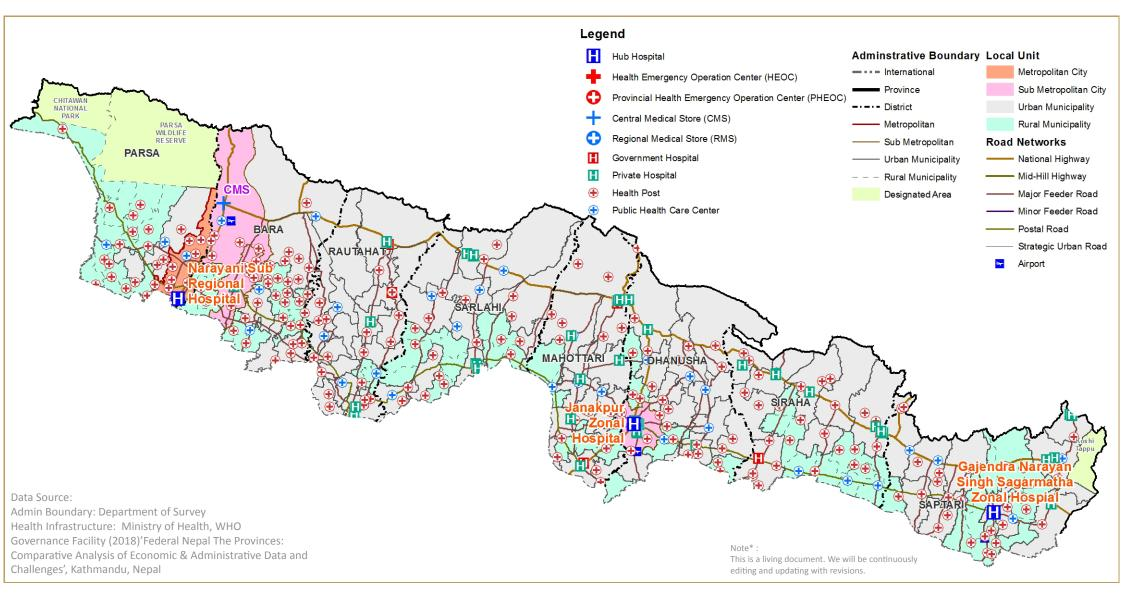
Agriculture 12.74%

948,640 Mt Total Available Food

1,060,488 Mt Food Requirement

PROVINCE 2 PROFILE

*** Health Services**



Total Public Health Facilities

820

Non-Public Health Facilities

3 Hub Hospital

Hospital (Public)

f 1 Central Medical Store $\,\, 17$

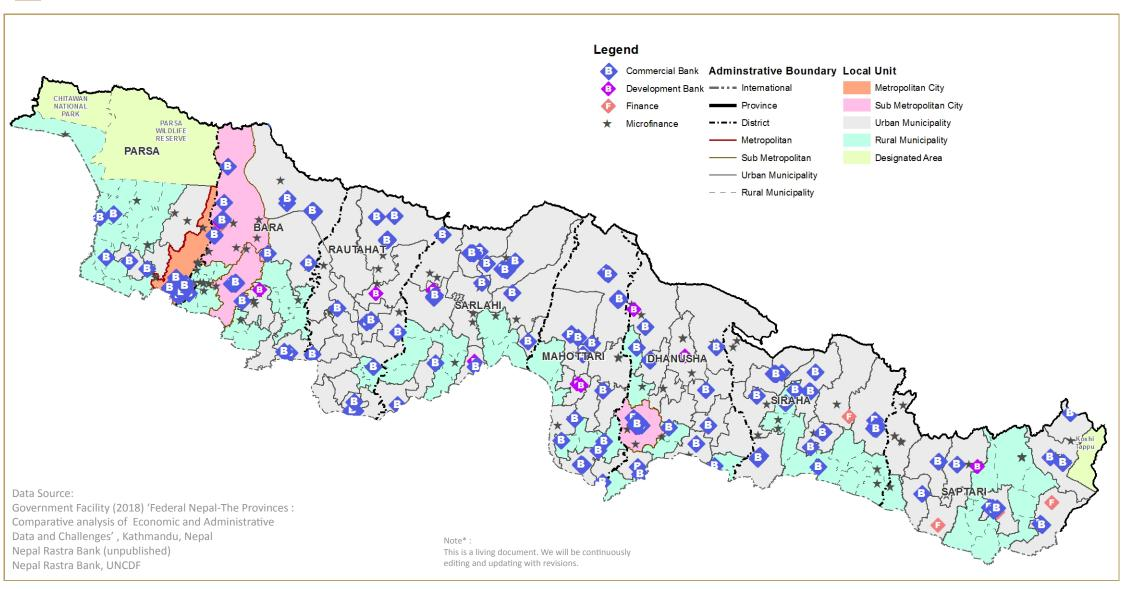
Primary Health Centre
Health Post

Urban Health Centre

5 Community Health Unit

8 Other Health Facility

Financial Services



Total Financial Institutions

285

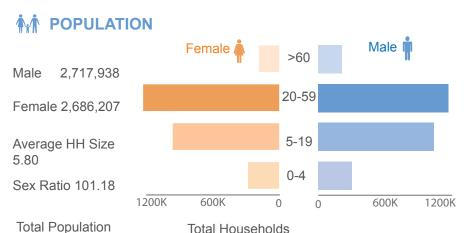
240 Commercial Banks
37 Development Banks

8 Finance

20,937
Population per Branch

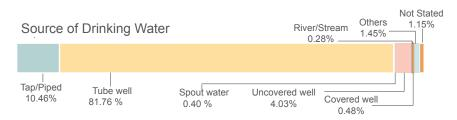
PROVINCE (2)PROFILE

as of May 2018

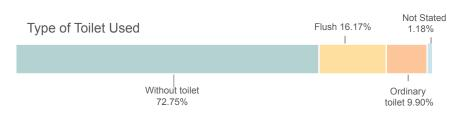


WATER AND SANITATION

5,404,145



932,308



HUMAN DEVELOPMENT INDICATOR



VULNERABLE

Lactating Population

10.5%

Estimated based on population age 00-23 months by total population.



Elderly



Differently abled

2.5% Estimated based on expected pregnant population by total population.

7.76%

40.978

Neonate

Pregnant

Population

2.1%

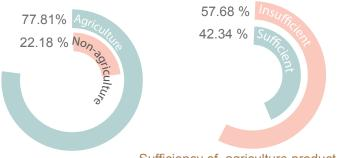
Estimated based on total live births by total population.

7.23%

30.456 Icons: https://thenounproject.com/

FOOD

Income source of the household



Sufficiency of agriculture product for household consumption

Sources

Population/WASH/Differently able/Elderly/Shelter: Province Summary Population Census 2011

Human Development/Education:

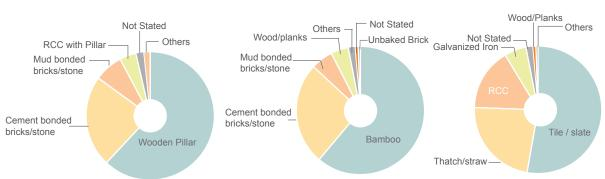
Government Facility (2018) 'Federal Nepal-The Provinces Comparative analysis of Economic and Administrative Data and Challenges (Nepal Human Development Report, 2014 & Population Monograph of Nepal Volume II, 2014; Flash Report 20 16/17, DoE

Vulnerable (Neonate, Pregnant & Lactating):

Calculated from Annual Report, DoHS (2016/17)

This is a living document. We will be continuously editing and updating with revisions.

SHELTER



Type of House Foundation

Type of Outer Wall

Type of Roof

EDUCATION

Schools

Total Primary Total Secondary Schools

Teachers

Total Students



3,546

2,203

25,766

1,308,019

